CAUTION: TRACINGS ARE NOT TO SCALE, FOR VISUAL APPRECIATION ONLY.

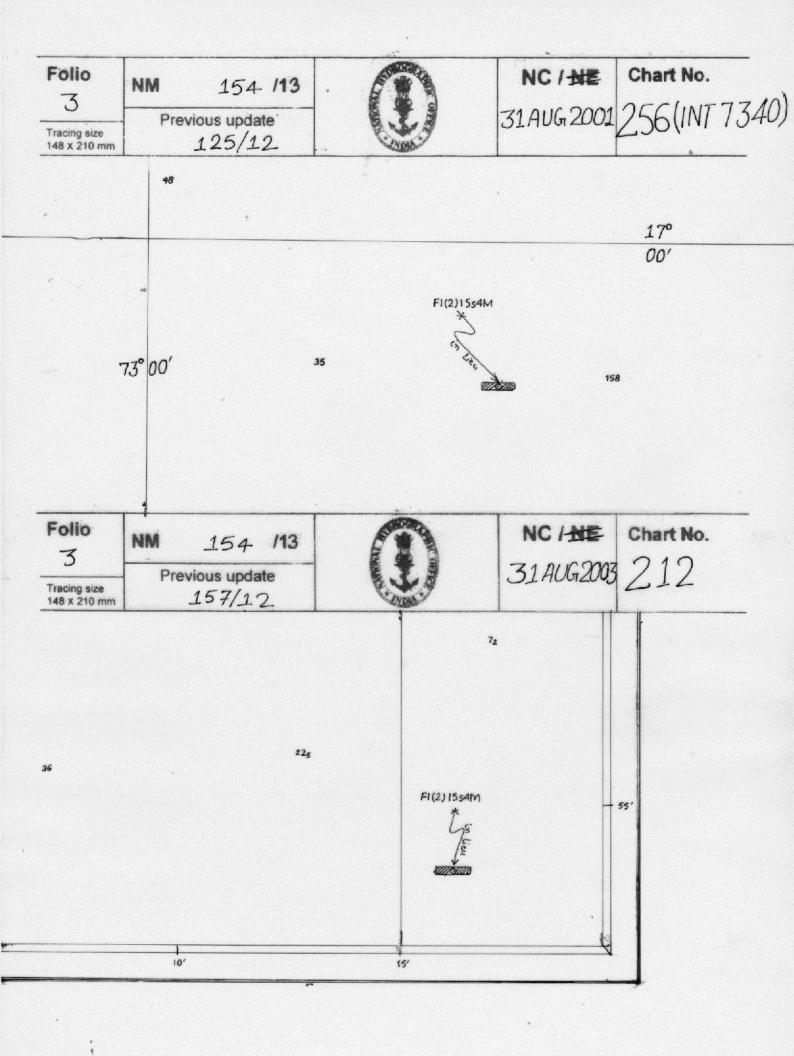


Chart No. Folio HE / NE 154 113 NM 3 29 FEB 2012 213 Previous update Tracing size 125/12 148 x 210 mm N 215 3 15 8 170 Folio NC /NE Chart No. 154 /13 NM 3 2028 31DEC 2003 Previous update Tracing size 148 x 210 mm 113/11 19

107

16°

F1(2)15s11m4M

* B. Lieux

172

73° 15′

Folio	NM 154 /13	·	AG/NE	Chart No.
Tracing size 148 x 210 mm	Previous update NE 15 DEC 2010		15 DEC 2010	2077
	139			
	*			400
			20	16°
		F1(2)15s11m4M 5:*		
15 ₆		Tean J		
	145 -	THE		
				73° 18′
7	3° 16′		6,	73 18
Folio 3	NM 154- /13		NC / NE	Chart No.
Tracing size 148 x 210 mm	Previous update NC 30 NOV 2012		30 NOV 2012	2074
		FIG		
	The state of the s	F1(2)15s11m4M		8
	3	4		
	3		54'	
			Ů	
	73°	PC A RD		
	73° 17′	R		

NC / 地 Chart No. Folio 155 /13 NM 29FEB2004 22 (INT 752) 3 Previous update Tracing size 147/13 148 x 210 mm 74° 00′ 675 34 14° 62 00' 103 40 NC /HE Folio Chart No. NM /13 293(INT 7022) 155 15FEB2004 Previous update Tracing size 123/13 148 x 210 mm 22 合件 14° 00'

60

74° 00'

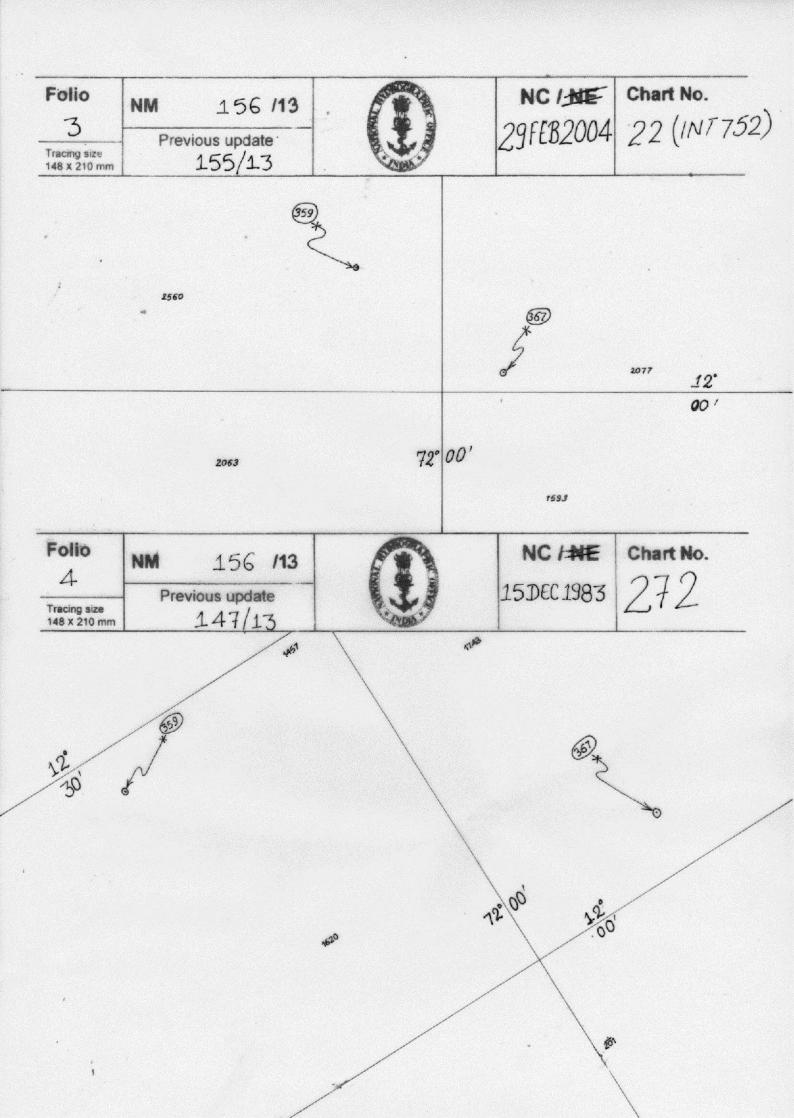
Chart No. Folio NC /NE 155 /13 NM 3 30 NOV 2002 257 (INT 7343) Previous update Tracing size 148 x 210 mm 114/13 33 -301 84F 74° 30' 31 .178 14° 00' Folio ME / NE Chart No. 155 /13 NM 3 15MAR 2011 2 16 Previous update Tracing size 233/12 148 X 210 mm 37 275 14° 15' 74° 15'

245

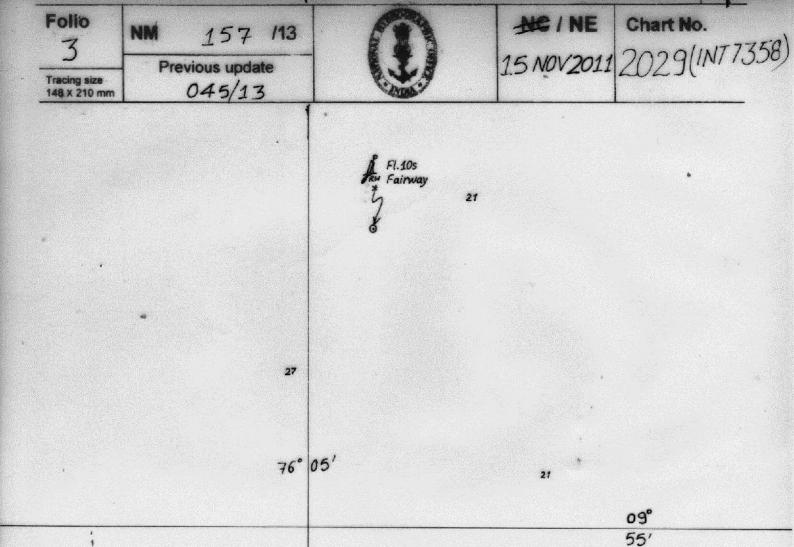
多奸

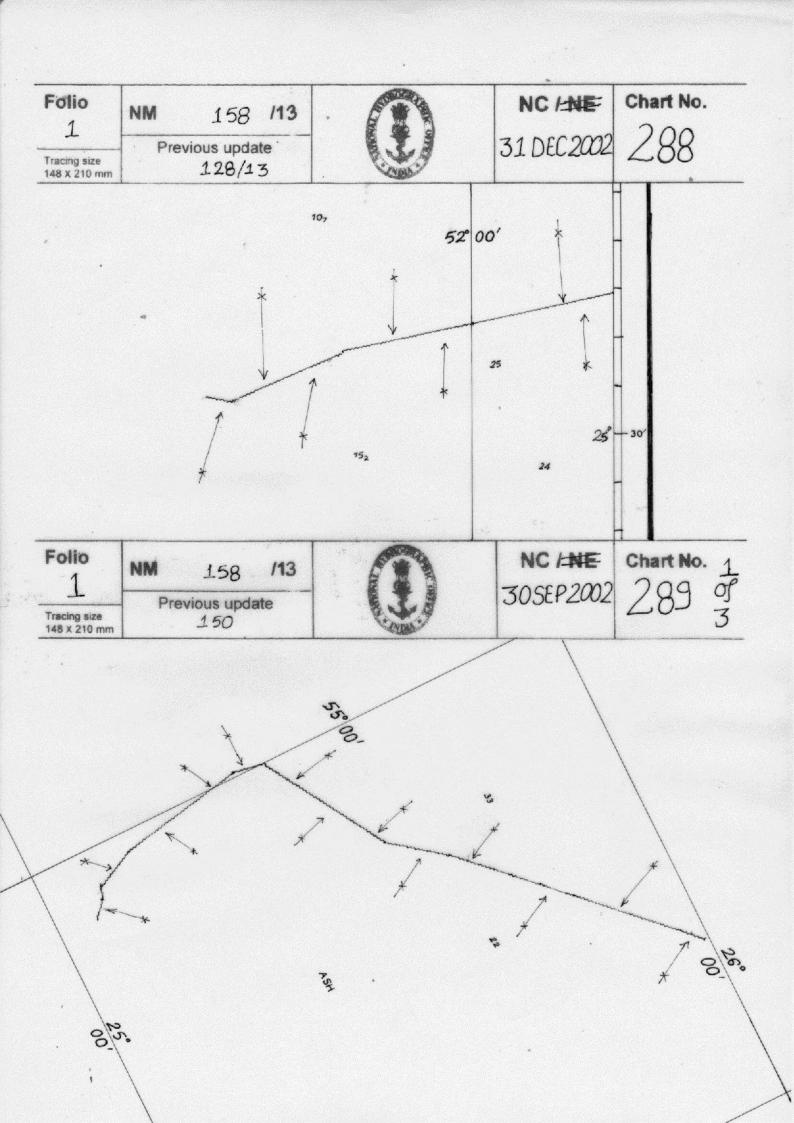
44

43



NC /HE Chart No. Folio 157 /13 NM 3 59 (INT 7356) 31 AUG 2001 Previous update Tracing size 273/12 148 x 210 mm 43 81 10° F1.105 00' Fairway 76° 00' 61 44 Folio NC /HE Chart No. 157 /13 NM 3 31JUL2002 Previous update 273/12 Tracing size 148 x 210 mm 38 27 10° 00' Fl. 105 Fairway 172 76° 00'





NC /NE Chart No. Folio NM 158 /13 30SEP2002 / Previous update Tracing size 148 X 210 mm 150/13 77 73 75 260 00 CAUTION: NOT TO SCALE, FOR VISUAL APPRECIATION ONLY

